

# DEVELOPMENTS IN SPILL RESPONSE

+ ILLUSTRATIVE CASE STUDY

15<sup>th</sup> February 2024

PAJ Oil Spill Workshop 2024





## CONTENTS

WHO IS ITOPF?

**GLOBAL SPILL TRENDS** 

**NEW DEVELOPMENTS** 


CASE STUDY: PRINCESS EMPRESS



#### **ITOPF'S AIM:**



PROMOTING EFFECTIVE SPILL RESPONSE













LONDON



ITOPF

SINGAPORE

4 1 ITOPF STAFF

18
RESPONDERS



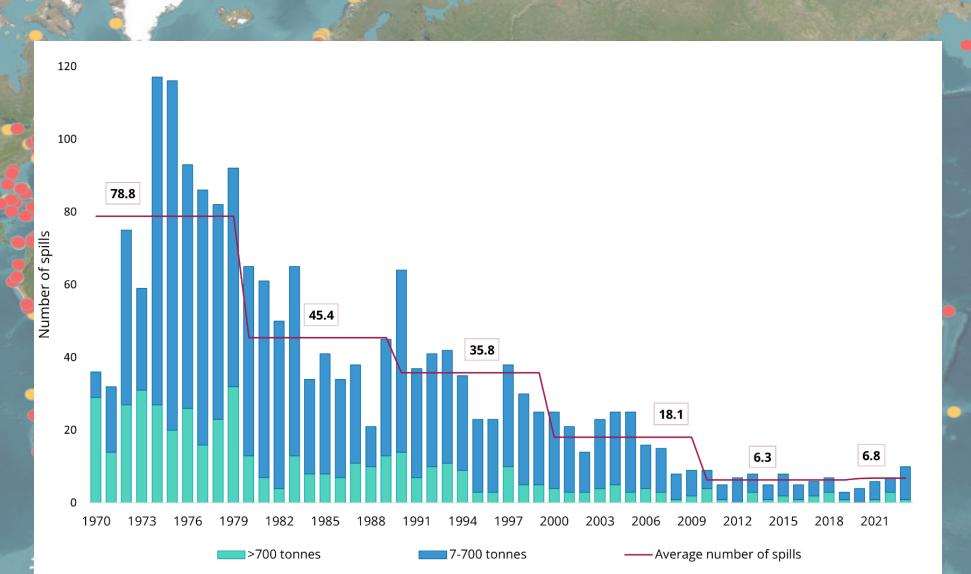


(Please do not email for an emergency situation)



# GLOBAL SPILL TRENDS

1970 - 2023





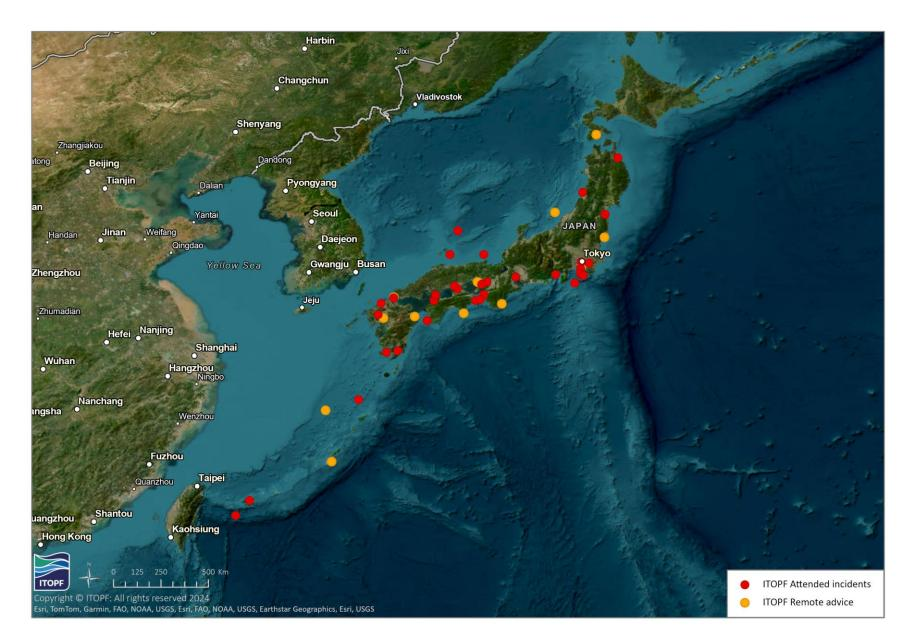
# THE ISSUE

Lack of preparedness Lack of awareness Lack of experience

But spills can and do still happen



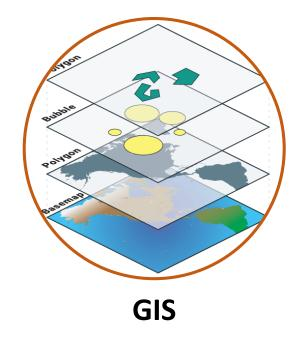
## **ITOPF IN JAPAN**















**DRONES** 





**DRONES** 

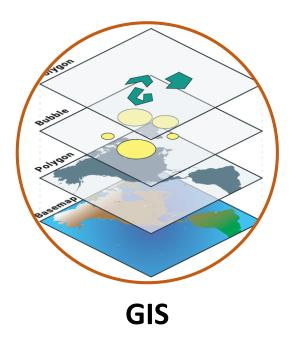




**SATELLITES** 

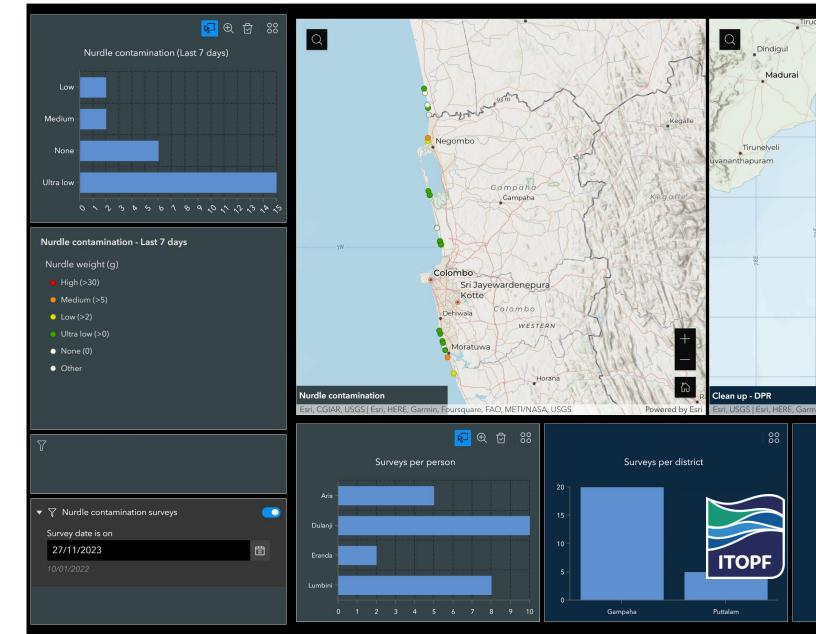


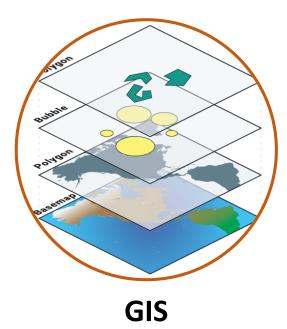






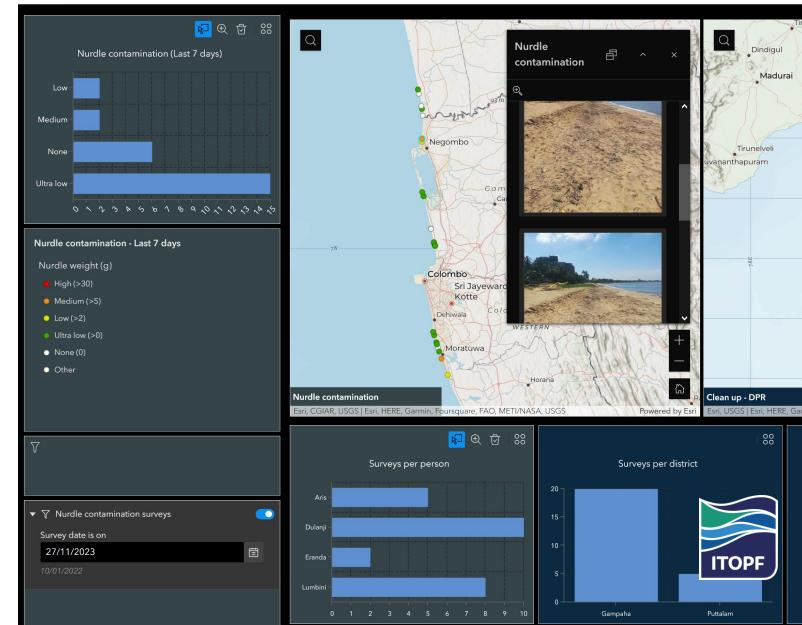
X-Press Pearl - Survey data summary (FOG)








X-Press Pearl - Survey data summary (FOG)





### REMOTE ADVICE VIRTUAL PLATFORMS

#### **WORK FROM HOME**














- Reduces impacts on quality of life for responders and their families;
- Reduces worker stress and tiredness by avoiding jet lag, fatigue etc, thereby increases productivity;
- Reduces the overall costs of mobilising and supporting large command centres of personnel;
- Reduces the GHG footprint of the response.







- Limits the ability to build relationships; as a result trust between different parties is harder to establish;
- Reduces the range of perspectives and limits the amount of technical input that can be provided;
- Key aspects may be missed by inexperienced responders;
- Training opportunities are limited.

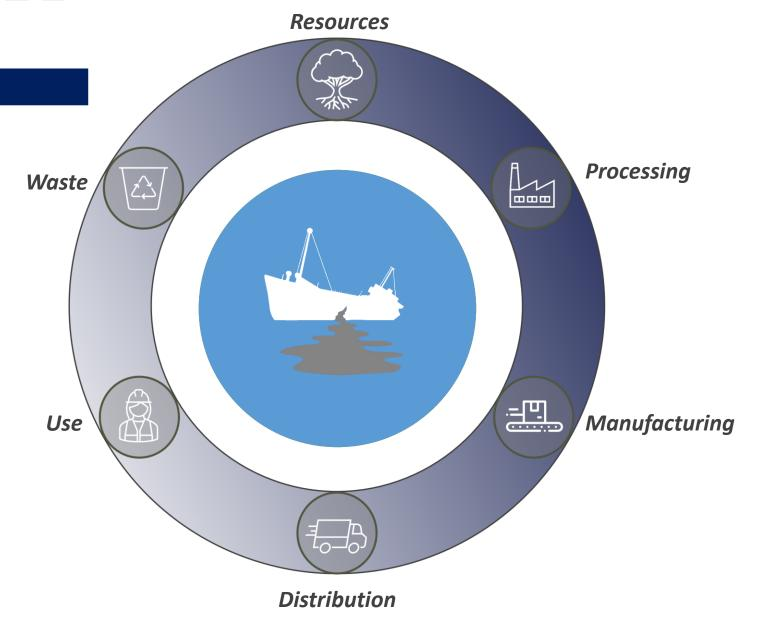




#### LIFE CYCLE

ANALYSIS

**Cradle to Grave** 





# POTENTIAL APPLICATIONS

## CONTINGENCY PLANNING



**Technical expertise** 



**Stockpiles** 

#### **OPERATIONS**



**Waste Management** 



**End-points** 

## PROJECT EVALUATION



Wreck removal





# LOW SULFUR FUEL OIL

Ultra low < 0.1% Very low < 0.5% Low < 3.5%

Parameters	Units	Test Results	Specification Limits
Density @ 15°C	kg/m3	878.9	( 975.0 Max )
viscosity @50°C	cSt	9.2	( 30.0 Max )
Upper Pour Point	°C	21	( 24 Max )
Carbon Residue	% (mass)	0.01	( 10.00 Max )
Flash Point	°C	> 70.0	( 60.0 Min )
Water	% (vol)	0.1	( 0.5 Max )
Sulphur	% (mass)	0.36	( 0.50 Max )







175





700

1,000

### **NURDLES**

#### What are nurdles?

- Pre-production plastic pellet
- Shipped in one tonne pallets of 25 kg bags
- Mixed with melted plastic fragments





#### HOW ARE NURDLES

# LOST?







#### **Pollutants of Concern**


Cargo: 825 MT IFO 380

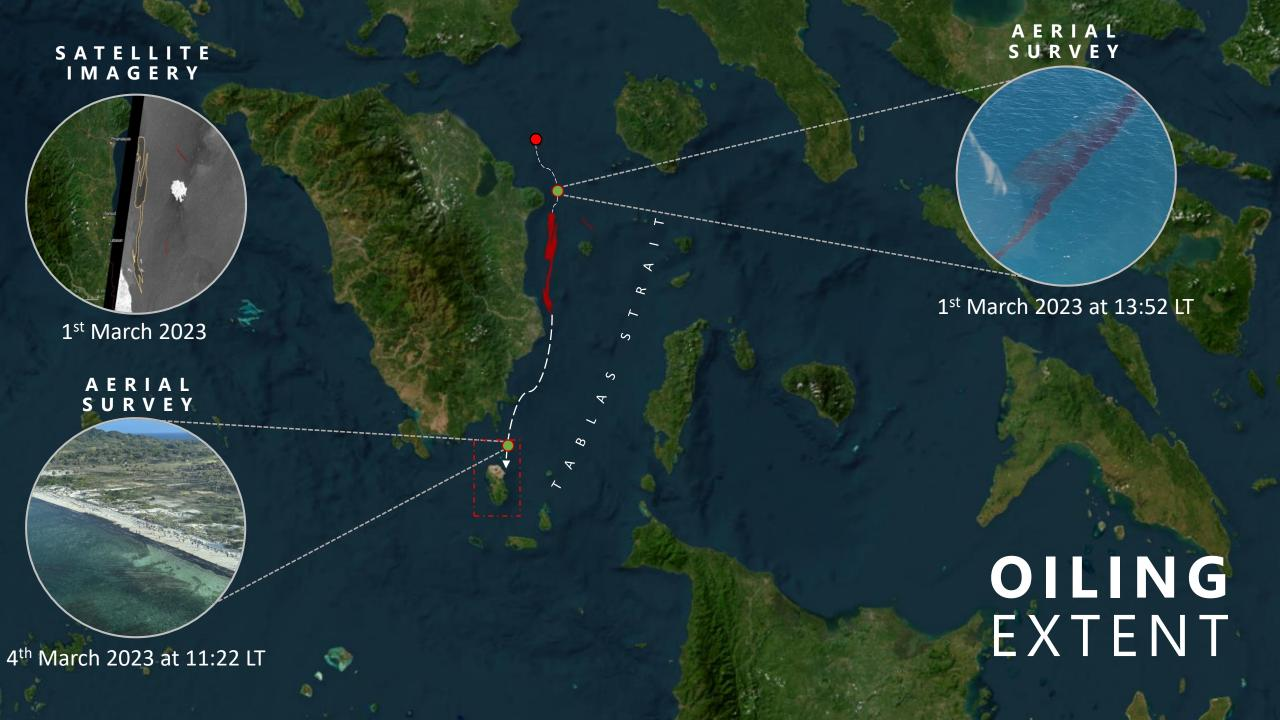


Bunkers: 113 MT diesel oil









## OILING EXTENT

**Western Visayas** 









### ENVIRONMENTAL SENSITIVITIES

Mamburao Marine Protected Areas (Mindoro) inamalayan Marine turtle nesting sites Coral reef Mangroves Sea grass o MPAs - Cabral, Reniel & Aliño P.M. & Balingit, A.C.M. & Alis, Christian & Arceo, Hazel & Nanola Jr, Cleto. (2014) The Philippine otected area (MPA) database. Philipp Sci Lett. 7. 300-308. Available at: www.database.mpasupportnetwork.com/

ITOPF prepared environmental sensitivity maps to characterise the ecological risks posed by the incident.









## Pola Semirara ontamination A NG Medium Cleaning in PRINCESS EMPRESS INCIDENT, THE PHILIPPINES NATIONAL SHORELINE CLEAN-UP PLAN Initial Draft: 29th March 2023

HARBOR STAR

## **SHORELINE SURVEY** REPORTING



**EXTENT OF OIL** 

Segment: Sabang F / Oonong A - B

Barangay: Tinogboc

DATE 08/03/2023

SITE

Lat: 12°02'27.3"N SURVEY START Long: 121°24'55.1"E LOCATION

TOTAL LENGTH 1.40 km

1.40 km

Surveyed:

NOTES Site is difficult to access – have to climb over large boulders to get from one beach to another.

Some access routes available for fit and active responders.

Further south cannot be surveyed due to no access by foot. High energy environment and therefore difficult to bring equipment via





Lightly oiled: Stains on pebbles and

Oily waste debris present in this area. Continuous to patchy stains and coats on rocks.

Moderately oiled:

 Covers on pebbles and Oiled organic materials noted on the backshore

Some oil present within the pores of the coarse sediment.

Heavily oiled: · Organic matter and natura

Cobbles and pebble

Lightly oiled: Tar balls

Heavy staining on the

strandline

· Sporadic oiled debris

Frequent occurrences of oilimpregnated sand, oiled plastic waste and debris


Continuous 20m band of heavily oiled debris and sediment. Liquid oil is present escaping





















#### SHORELINE OPERATIONS



















#### MANGROVES

OIL vs CLEAN-UP IMPACTS

## CHALLENGES

LOGISTICS



MANY INACCESSIBLE AREAS WASTE MANAGEMENT



COMPLEX LOGISTICS & UNCLEAR FRAMEWORK

#### MANGROVE FORESTS



ROCKY SHORES





## ENVIRONMENTAL DAMAGE

RAPID ASSESSMENT



CORAL

REEFS

SEAGRASS BEDS




FISH SAFETY & CHEMICAL ANALYSIS



# CLAIMS OFFICES

## FISHING & AQUACULTURE ECONOMIC IMPACTS





LOCAL FISHERIES
CHARACTERISATION
ASSESSMENT

### SUMMARY OF ITOPF'S INFLUENCE



